HAZARD MITIGATION ASSISTING & PLANNING FOR COMMUNITY RESILIENCY



WHAT DOES "MITIGATION" MEAN?

Mitigation: "to make less severe"

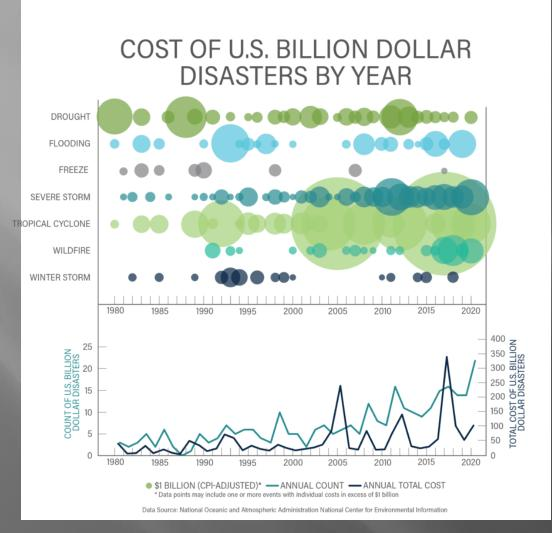
Mitigation Actions are sustained actions taken to reduce or eliminate <u>long-term</u> <u>risk</u> to humans and improved property from hazards.

- Protect People, Structures and Improved Property
- Protect First Responders by Reducing the Need to Respond
- * Reduce **Economic Disruption**
- * Reduces **Recovery Time** & **Costs**
- Reduces Personal Heartache keeping people in their homes,
 schools and houses of worship



http://floodbreak.com/projects/hospital-solutions/

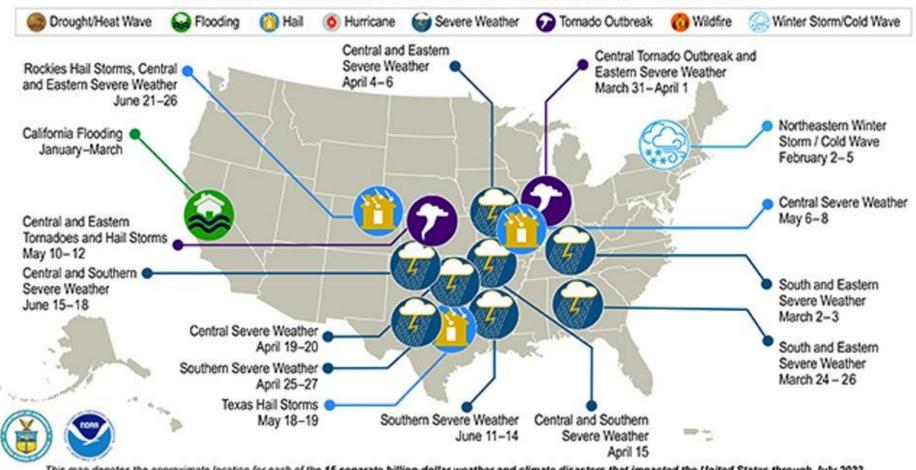
Costs and Future Savings





nibs oro/mitigationsavas

U.S. 2023 Billion-Dollar Weather and Climate Disasters



This map denotes the approximate location for each of the 15 separate billion-dollar weather and climate disasters that impacted the United States through July 2023.

Hazard Mitigation (HM) Plan

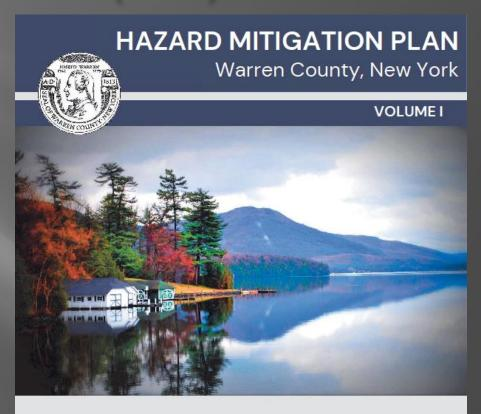
A plan required for every municipality and updated/new every 5 years.

Assists to identify cost-effective actions to risks.

Provides a roadmap for project and program implementation

Make communities eligible for certain FEMA funds

Approved January 2024



2023



Types of Mitigation Actions









STRUCTURAL PROJECTS

Acquisition

Elevation

Retrofits

Drainage

PLANS and/or REGULATIONS

Zoning Codes

Ordinances

Open Space Plan

NFIP

EDUCATION & OUTREACH

Public Awareness

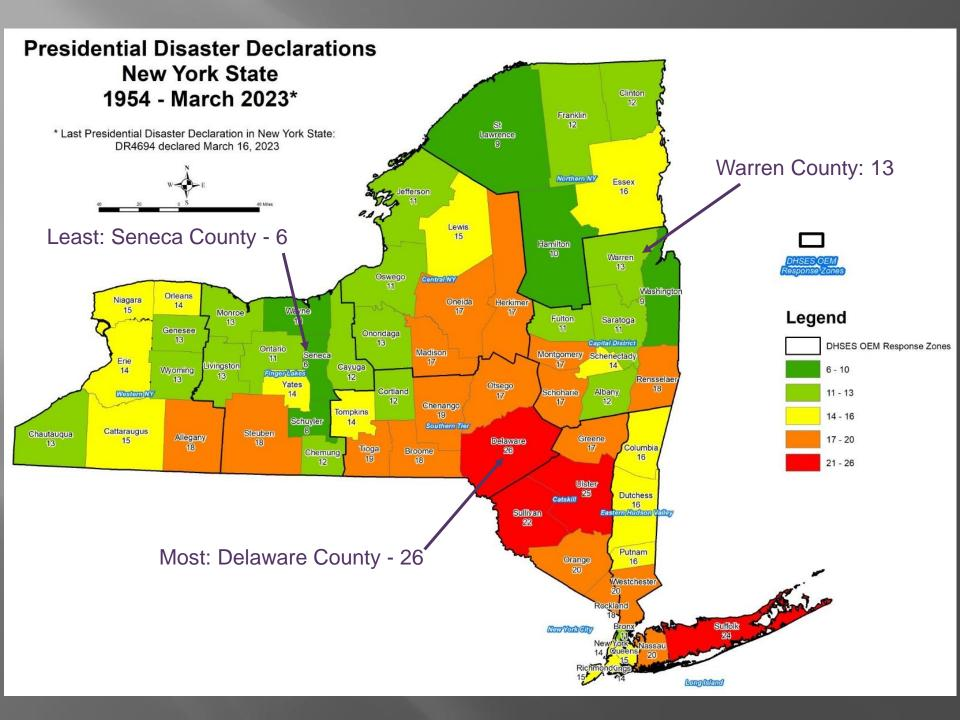
Outreach

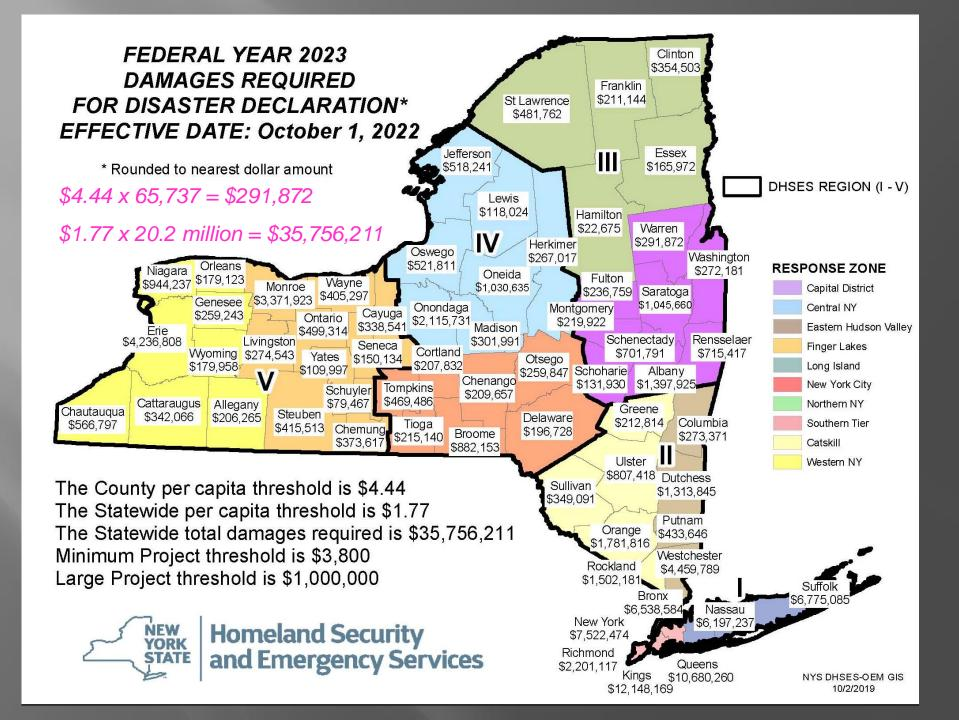
Educational Programs

NATURAL RESOURCE PROTECTION

Stream and Wetland Restoration

Erosion Control





Recognized Natural Hazards/Risks for HMG

- 1. Flood/ice jams
- 2. Ice storms
- 3. Winter storm/Heavy snowfall
- 4. Severe storms/Hail
- 5. Infestation
- 6. Wildfire/Fire
- 7. Earthquake

Flooding is our number one natural hazard in Warren County and the deadliest in the USA.





Flood/Ice Jam

THE POST-STAR, GLENS FALLS, N. Y., WEUNESDAY, MAR



FR. STAY WAY FROM MY DOOR. You'll the established expressed by residents of film as on he just fit. The Rudines direction the 60%-fact brilly on the read from Warrendowy to be treat. The house to the besignering the Quient William Commercials end of these resident are most proposed to the first proposed by the flavor middlesty bushes home. The less during one for middlesty bushes home. The less during one for normalizing high on the steme

Ice bound **blues**



Pries serial photograph of an loe jam on the fuduous River at the Route 416 bridge states whereas the Route 416 bridge states Warrensburg and Thurman shows ortions of Route 418 and Warrensburg load flooded just couth of the bridge.



Blocked roads a big headache

If it were not for the treatily, private reads tree their beam off lease 118. John and See And Bowers of Watermanhang would have been tapped for mostly a wast by the loc-ard water free country over the hards of the Hadron River leat week.

The Browns when able to get to work and to the state by driving time fore-wheel drive made over the two disk mode that lod to dry parameters on the other side.

"It was kied at modely." Brown wie, The endy other showned me are not well. When the passance a pat well when the passance and the short the passance and the passance is in thousand a place that the passance is in thousand a place to make a passance and the pa







Severe Storm/Hail



Ice Storms





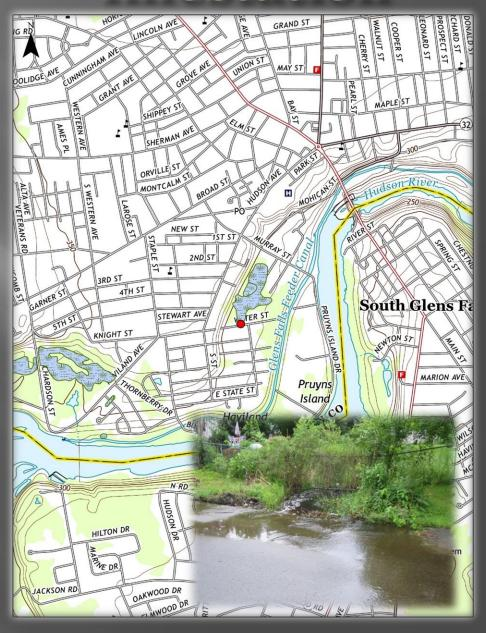
Winter Storm/Heavy Snowfall



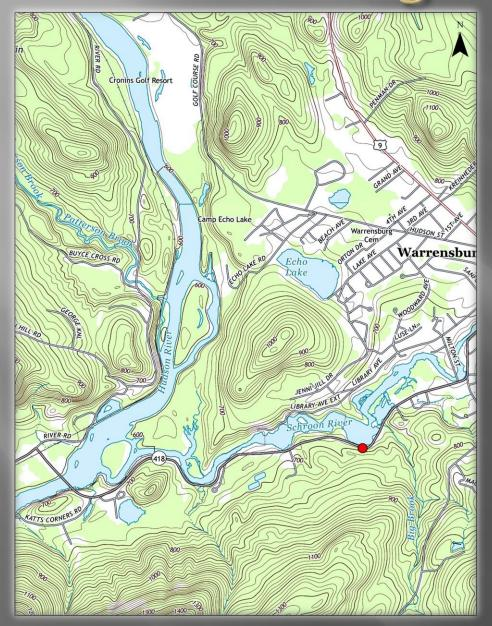




Infestation



Mass Wasting

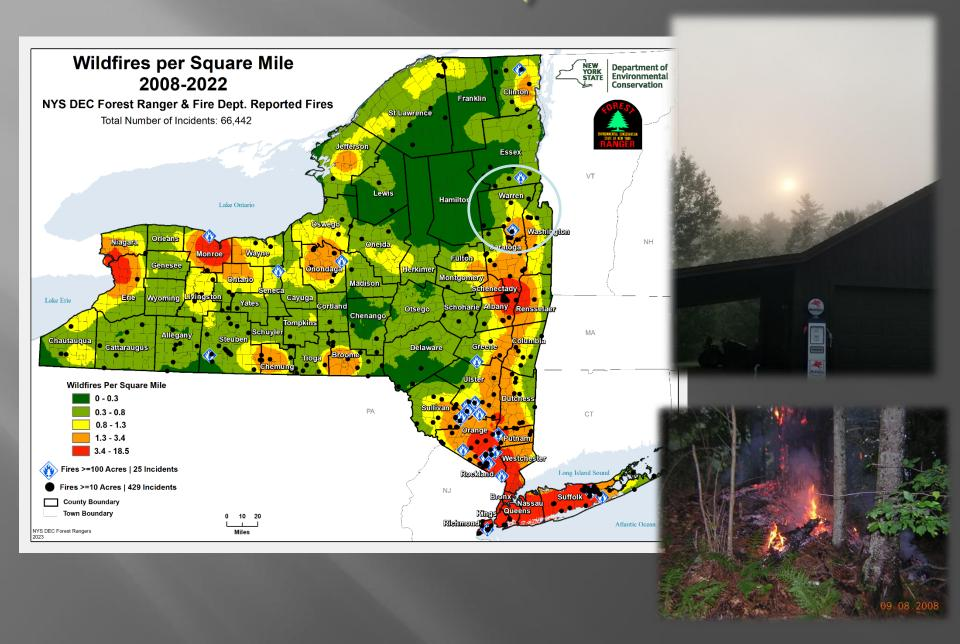







Amy Hirsch, WC OES

Wildfire/Fire





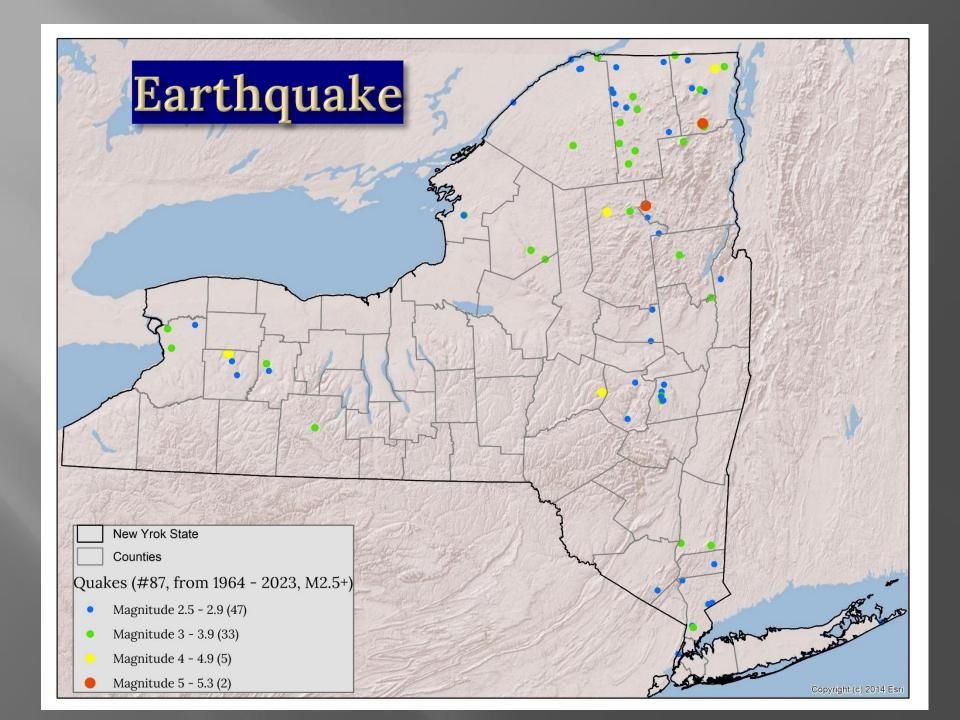
https://nystateparks.blog/tag/pitch-pine/

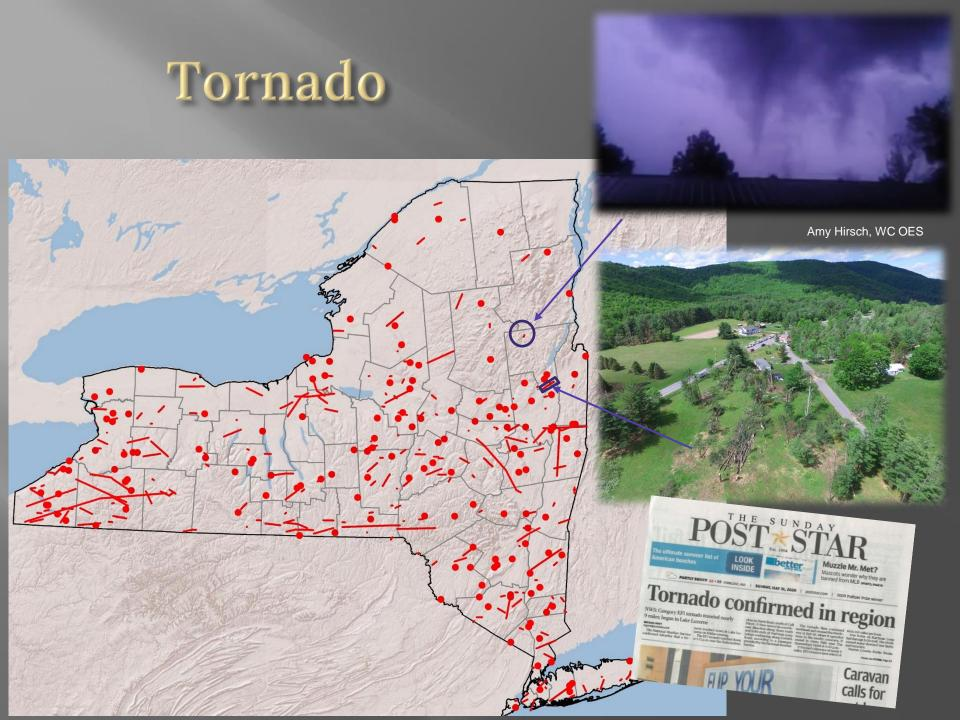


https://www.conifers.org/pi/Pinus_rigida.php



https://www.srs.fs.usda.gov/pubs/misc/ag_654/ volume_1/pinus/rigida.htm





Warren County Annex

- Specific projects and goals for County resiliency
- Reviews existing community capacity and identifies areas for improvement.
- Many data sheets and maps that provide info for specific hazards and events that have impacted the town



Cite
Jurisdiction (code of has this? plan, da

(Yes/No)

Citation and Date
(code chapter or name of Authority
plan, date of enactment or (local, county,
plan adoption) state, federal)

Individual / Department / Agency Responsible

available resources during an emergency, provide for the utilization and coordination of local government, state and federal programs to assist disaster victims, and to prioritize the response to the needs of the elderly, disabled, low income, and other groups which may be inordinately affected, and provide for the utilization and coordination of state and federal programs for recovery from a disaster with attention to the development of mitigative programs.

The Plan includes annexes for hazardous material restance, hazardous weather, and mass care.

Continuity of Operations
Plan

Yes

War en County Continuity of Local, County
Operations Plan (COOP)

Office of Emergency
Services

How has or will this be integrated with the HMP and has a violential thing the integrated with the HMP and has a violential thing the continuity of Operations (COOP) Plan presents the herats, hazards, and vulnerabilities that an agency is subject to during daily operations. A COOP Plan also establishes what the mission essential functions (MEF) are for the County as well as for each department or agency. MEFs are the limited set of government functions that must be continued throughout or resumed rapidly after a disruption of normal activities. Critical tasks are those actions that are necessary to maintain or restore Warren County's MEFs.

The ability for Warren County to maintain its critical services to County residents during emergencies is vital. To that end, effective planning is the key to ensuring a timely response and sustainment of critical services. In order to achieve that goal, Warren County identified MEFs and resources to ensure that those functions can be continued throughout or resumed rapidly after a disruption of normal activities. The Warren County COOP Plan ensures county-level MEFs that are crucial for providing basic services necessary to the health and safety of the people within Warren County are supported.

Substantial Damage

Response Plan

Threat & Hazard | No | - | - | - |
Identification & Risk | Assessment (THIRA)

Post-Disaster Recovery | No | - | - | - |
Public Health Plan | No | - | - | - |

Other | Yes | Warren County Excessive Heat | County | Warren County | Emergency | Services |

How has or will this be integrated with the HMP and how does this reduce risk?

The purpose of this Annex is to guide County agencies and Operational Area jurisdictions during an Excessive Heat Event. This Annex identifies resources, actions and critical issues regarding a weather event, including monitoring, public information, and congregate care and/or shelter. This Annex should be used in conjunction with the Warren County Comprehensive Emergency Management Plan (CEMP) and follow the Emergency Operations Center (EOC) guidelines whenever needed.

This Annex is intended to provide a written plan to assist Warren County agencies with managing information and responding to an Excessive Heat Event. As with all emergency plans, these guidelines will provide relevant agencies and decision makers with flexible tools, options and considerations as the situation dictates and evolves.



Project#	Project	Hazard(s) Addressed	Brief Summary of the Original Problem	Responsible Party	Status (In Progress, Ongoing, No Progress, Complete)	Evaluation of Success (if project status is <u>complete)</u>	Next Steps 1. Project to be included in 2023 HMP or Discontinue 2. If including action in the 2023 HMP, revise/reword to be more specific (as appropriate). 3. If discontinue, explain why.
WC-10	vegetative debris, and the overall management of that debris. This plan shall consider the debris management challenges presented by the 500- year event Develop County	Severe		WCOES,	Completed July	Cost	1. Discontinue.
	COOP/COG Plan: A County COOP/COG plan will have provisions in place for notification, what facilities/services must be continuous, which ones must be available when, alternate locations. Municipalities would need to develop their own COOP plans	Storm; Severe Winter Storm; Infestation		WCDPW; A/GFTC; all municipalities	2017 and updated annually.	Level of Protection Damages Avoided; Evidence of Success	2. 3. Complete.
WC-11	County-Wide Housing Location/Relocation Planning Initiative for Disaster Displaced Residents and Structures: Warren County Office of Emergency Services to develop and implement a program to work with all Warren County municipalities to identify sites within the community suitable for relocation of houses out of the floodplain, or building new houses	All Hazards		Warren County Office of Emergency Services	No progress	Cost Level of Protection Damages Avoided; Evidence of Success	2. WCOES will develop a Plan for Displaced Residents, once approved and appendix will be added to this plan 3.



Project#	Project	Hazard(s)	Brief Summary of the Original		Status (In Progress, Ongoing, No	Evaluation of Success (if project status is <u>complete</u>)	Next Steps 1. Project to be included in 2023 HMP or Discontinue 2. If including action in the 2023 HMP, revise/reword to be more specific (as appropriate).
Δ.		Addressed	Problem	Responsible Party	Progress, Complete)		If discontinue, explain why.
	or modify their local codes. The County can and will encourage local municipalities to review their codes to determine if there are any mitigations measures						
	that can be included in						
WC-14	any amendments. Review and update County and municipal	All Hazards		WCDPCD	No Progress	Cost Level of	1. Include in 2023 HMP 2.
	plans to integrate goals, objectives, and activities from this HMP which are not found in existing regulatory documents, as appropriate.					Protection Damages Avoided; Evidence of Success	3.
WC-15	Continue to enhance and maintain the critical facility database developed during, and as	All Hazards		WCDPCD	Ongoing Capability	Cost Level of Protection	1. Discontinue 2. 3. Ongoing capability
	a critical part of, this hazard mitigation plan update process. Continue to leverage this database to identify vulnerable critical facilities in support of mitigation action WC-18 and -19 below.					Damages Avoided; Evidence of Success	
WC-16	County Stormwater Management/MS4: Complete county-wide mapping for stormwater management and MS4 compliance. Continue	Flood, Severe Storm		Warren County Soil and Water Conservation District (WC SWCD)	Ongoing capability	Cost Level of Protection Damages Avoided;	Discontinue Congoing capability



NEWS

2023 Archives

2022 Archives

2021 Archives

2020 Archives

Media Contact: Don Lehman, lehmand@warrencountyny.gov. Ph: 518.761.6563

Warren County Creates New Website To Report Storm Damage



Aug 3, 2022

Warren County creates new website to report s

<u>Warren County Office of Emergency Services</u> has unveiled a new online tool to allow resident damage they spot in their neighborhoods or elsewhere in Warren County.

Developed in conjunction with <u>Warren County Planning & Community Development</u>, the <u>Wa</u> easily allows residents and visitors to let county personnel know of damage they encounter of storms.

The information that is received through the application will be compiled by Office of Emergoresponders, public works departments and state or federal agencies as needed.

This information will be particularly useful for documentation when county and local agencie

This new website is not for use in reporting emergency situations, as residents should continuare urgent storm-related issues, such as injuries, fires, downed electrical lines and flooding that

Said Ann Marie Mason, Warren County Director of Emergency Services: "We believe this we record storm damage to pass on to our local partners as well as state and federal agencies in make repairs is sought. We thank our colleagues at Warren County Planning & Community D





The Warren County Storm Reporter allows citizens to assist first responders and emergency service staff by providing real-time information about severe weather events and damage to infrastructure in Warren County. This information will be used to help inform effective and timely planning and response to storm conditions and damage. Information submitted may be shared with first responders, town officials, the Warren County Office of Emergency Services, the Warren County Department of Public Works, and the general public, if

Please call 911 for all emergencies.

What are you reporting?	
Severe Weather	
Storm Damage	
What is the location of your reportence an address	t?*
What is the date and time of your	observation?*





Jim Lieberum, CPESC District Manager Hazard Mitigation Coordinator 518.623.3119

jiml@warrenswcd.org

