

Development Opportunities

Contact:

Don DeGraw
 Airport Manager
 (518) 792-5995
 ddegraw@warrencountydpw.com

Airport Administration 443 Queensbury Avenue, Suite 201 Queensbury, NY 12804









Location

Warren County offers numerous strategic location advantages including:

- Stable population base and workforce
- Robust transportation network
- Access to three major international metros
- Proximity to major technology centers
- Medical device cluster within Warren County
- · Proximity to top notch education & training
- Proximity to materials & produce
- World class recreation & tourism
- Logistics









Overview

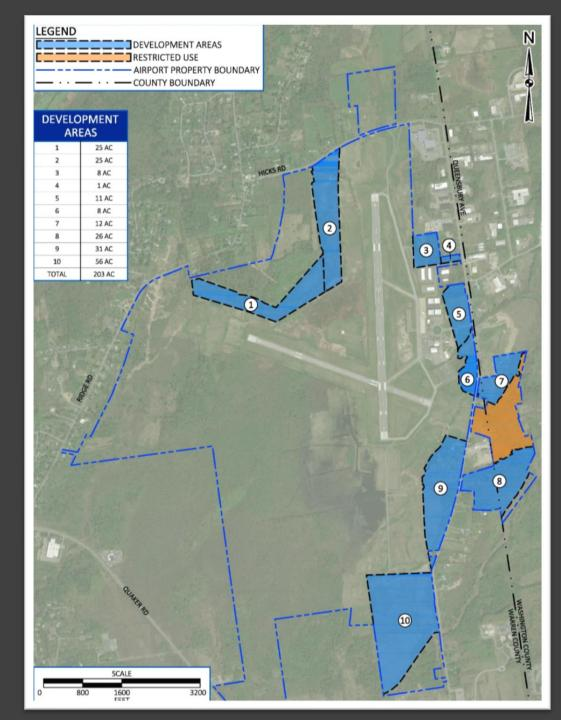
- 200+ Acres Available
- Extensive Queensbury Avenue Frontage
- Land Suited for Aeronautical & Non-Aeronautical Uses

Aeronautical Uses

- Preferable Sites are Limited
- Snapshot of Typical Uses:
 - Aircraft Storage Hangars
 - Specialty Aircraft Service Operator Facilities
 - Other Aeronautical Support Facilities such as Ground Transportation Operators

Non-Aeronautical Uses

- Various Sites/Locations
- Zoning Allows for a Mix of Commercial & Light Industrial Types
- Snapshot of Typical Permitted Uses:
 - Business Services
 - Large & Small Offices
 - Light Manufacturing
 - Warehousing
 - Storage
 - Trucking/Distribution





General:

• Location: North of Runway 12

· Current Zoning: Industrial District, 1 Acre Minimum

· Size: 25 Acres

• Preferred Development Scenario: Non-Aeronautical Use or Solar

Maximum Building Height: Varies Up to 60' (Part 77 Transitional Surface)

Utilities:

• Public Water: Available on Hicks Road

• Water Extension: 1,500'

• Public Sewer: Available on Queensbury Ave

Sewer Extension: 7,520'

• Nearest Substation: 8,623' (Straight Line)

Electric: Three-phase Electric Available on Queensbury Ave

• Telcom: Broadband Available on Queensbury Ave

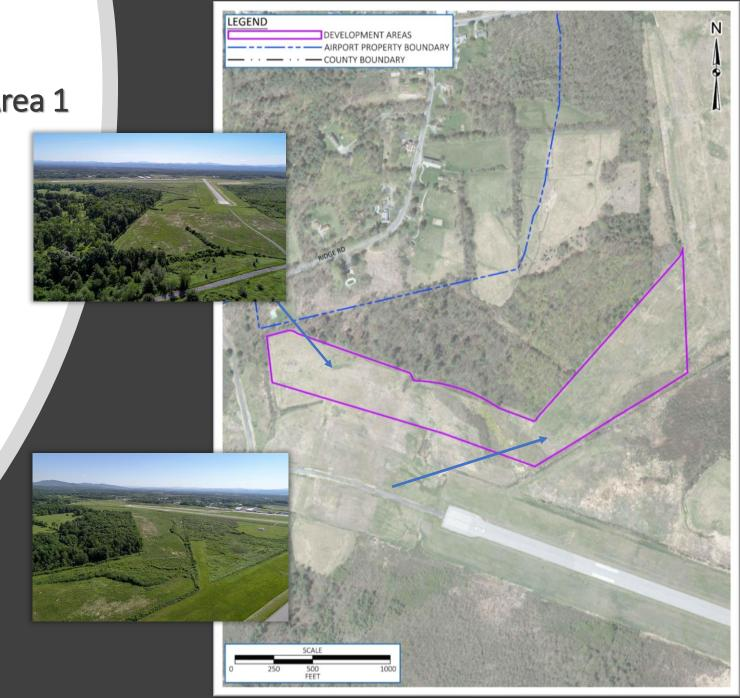
Description & Requirements:

 Site Accessible to Hicks Road Through Development Site 1 and Retains a Forested Before Between Residences on Ridge Road

 Ideal for Phase Development with Development Site 1 or for Standalone Low Intensity Use (Solar)

• FAA Approval Requirements:

- Change of Use Approval
- Airspace Review
- Glare Analysis for Solar Development
- · Pen and Ink Change to ALP
- NEPA Requirements Dependent upon Proposed Development





General:

• Location: Hicks Road, West of Runway 19

• Current Zoning: Industrial District, 1 Acre Minimum

Size: 25 Acres

• Preferred Development Scenario: Aeronautical Use

• Maximum Building Height: Varies Up to 60' (Part 77 Transitional Surface)

Utilities:

• Public Water: Available on Hicks Road

• Water Extension: 1,270'

• Public Sewer: Available on Queensbury Ave

Sewer Extension: 4,090'

• Nearest Substation: 10,210' (Straight Line)

• Electric: Three-phase Electric Available on Queensbury Ave

• Telcom: Broadband Available on Queensbury Ave

Description & Requirements:

• Site Features Road Frontage on Hicks Road with Public Water/Sewer Nearby

 Site is Readily Accessible to Runway 19 and is Ideally Situated for Aeronautical Use

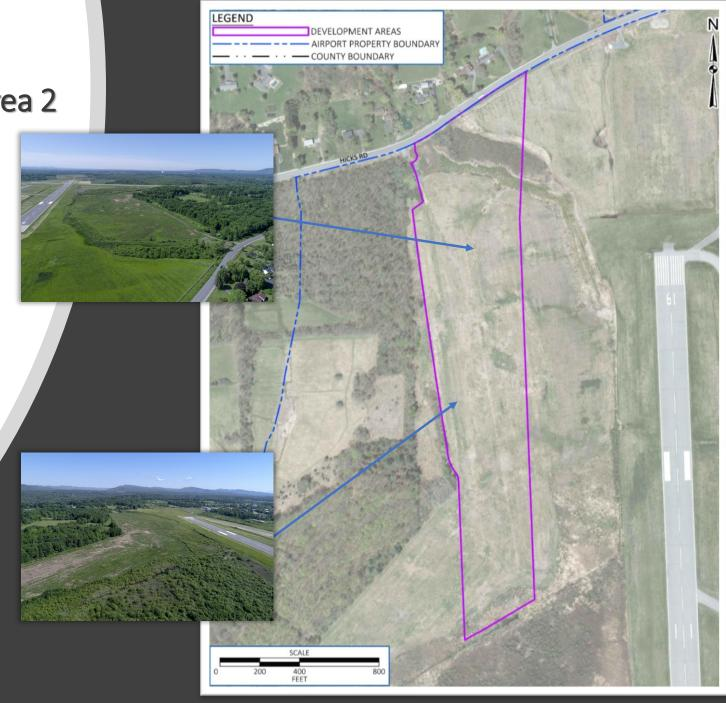
FAA Approval Requirements:

· Change of Use Approval

Airspace Review

• Glare Analysis for Solar Development

• Pen and Ink Change to ALP





General:

• Location: North of 10 bay T-hangars, West of Taxiway A

• Current Zoning: Industrial District, 1 acre minimum

· Size: 8 acres

• Preferred Development Scenario: Aeronautical Use

Maximum Building Height: 25' (CFR Part 77)

Utilities:

• Public Water: Available on Queensbury Ave

Water Extension: 320'

• Public Sewer: Available on Queensbury Ave

Sewer Extension: 760'

• Nearest Substation: 8,660' (Straight Line)

• Electric: Three-phase Electric Available on Queensbury Ave

• Telcom: Broadband Available on Queensbury Ave

Description and Requirements

 Site is Ideally Situated for Aeronautical Development with Easy Access to Runway 1-19 and Conveniently Located to the Terminal Area

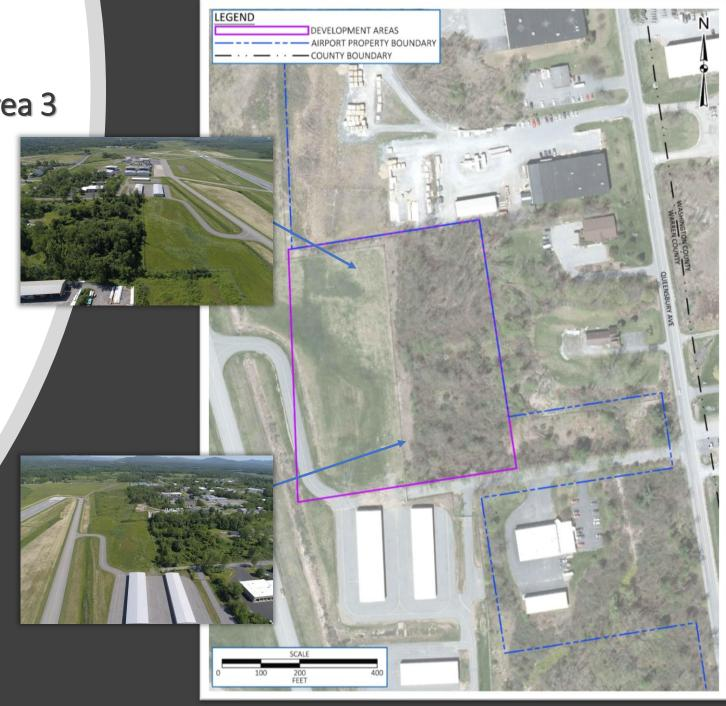
• FAA Approval Requirements:

Change of Use Approval

Airspace Review

• Glare Analysis for Solar Development

Pen and Ink Change to ALP





General:

• Location: Queensbury Ave, North of Airport entrance

• Current Zoning: Industrial, 1 acre minimum

Size: 1 acre

• Preferred Development Scenario: Non-Aeronautical Use

Maximum Building Height: 60' (Zoning)

Utilities:

• Public Water: Available on Queensbury Ave

• Water Extension: 70'

• Public Sewer: Available on Queensbury Ave

Sewer Extension: 290'

• Nearest Substation: 8,660' (Straight Line)

• Electric: Three-phase Electric Available on Queensbury Ave

• Telcom: Broadband Available on Queensbury Ave

Description and Requirements

 Site is Situated East and Adjacent to Development Area 3 with Queensbury Avenue Frontage

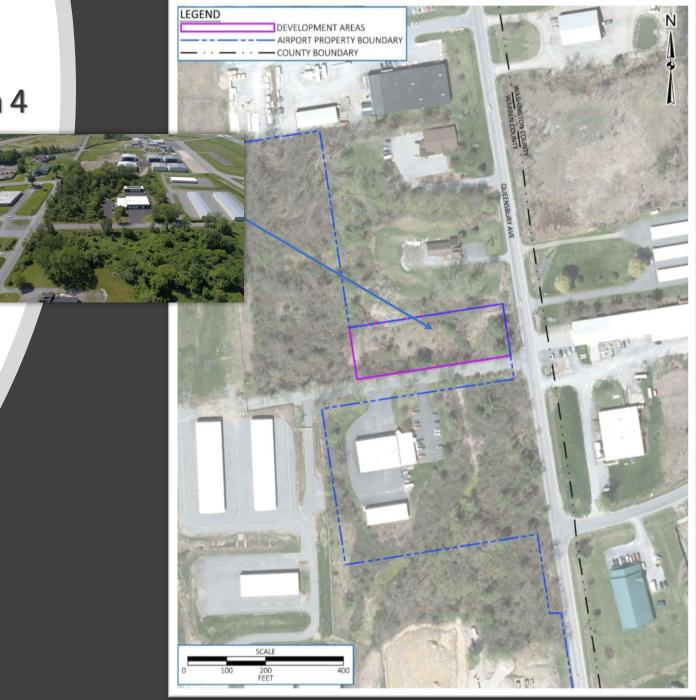
• FAA Approval Requirements:

· Change of Use Approval

Airspace Review

• Glare Analysis for Solar Development

· Pen and Ink Change to ALP





General:

• Location: Queensbury Ave/Airport Entrance

• Current Zoning: Industrial District, 1 acre minimum

Size: 11 acres

• Preferred Development Scenario: Aeronautical Use

• Maximum Building Height: 60' (Zoning)

Utilities:

• Public Water: Available on Queensbury Ave

• Water Extension: 240'

• Public Sewer: Available on Queensbury Ave

• Sewer Extension: 290'

• Nearest Substation: 6,864' (Straight Line)

• Electric: Three-phase Electric Available on Queensbury Ave

• Telcom: Broadband Available on Queensbury Ave

Description and Requirements

 Site offers Prime Terminal Area Location, Adjacent to other Aeronautical Uses and Offering Significant Queensbury Avenue Frontage

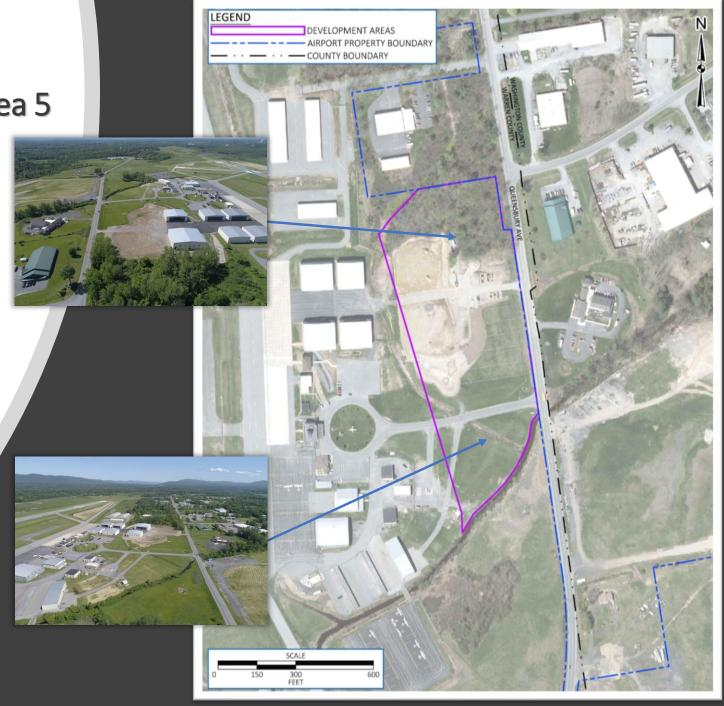
• FAA Approval Requirements:

Change of Use Approval

Airspace Review

• Glare Analysis for Solar Development

· Pen and Ink Change to ALP





General:

- Location: Queensbury Ave west of Runway 30
- Current Zoning: Industrial District, 1 acre minimum
- Size: 8 acres
- Preferred Development Scenario: Non-Aeronautical Use
- Maximum Building Height: 15' (CFR Part 77)

Utilities:

- Public Water: Available on Queensbury Ave
- Water Extension: 190'
- Public Sewer: Available on Queensbury Ave
- Sewer Extension: 30'
- Nearest Substation: 6,019' (Straight Line)
- Electric: Three-phase Electric Available on Queensbury Ave
- Telcom: Broadband Available on Queensbury Ave

Description and Requirements

- Site offers Terminal Area Location, Adjacent to Large Paved Aircraft Parking Apron and Offering Significant Queensbury Avenue Frontage
- FAA Approval Requirements:
 - Change of Use Approval
 - Airspace Review
 - Glare Analysis for Solar Development
 - Pen and Ink Change to ALP
 - NEPA Requirements Dependent upon Proposed Development





General:

 Location: East side of Queensbury Ave, West of Runway 30, site is partially in Washington County

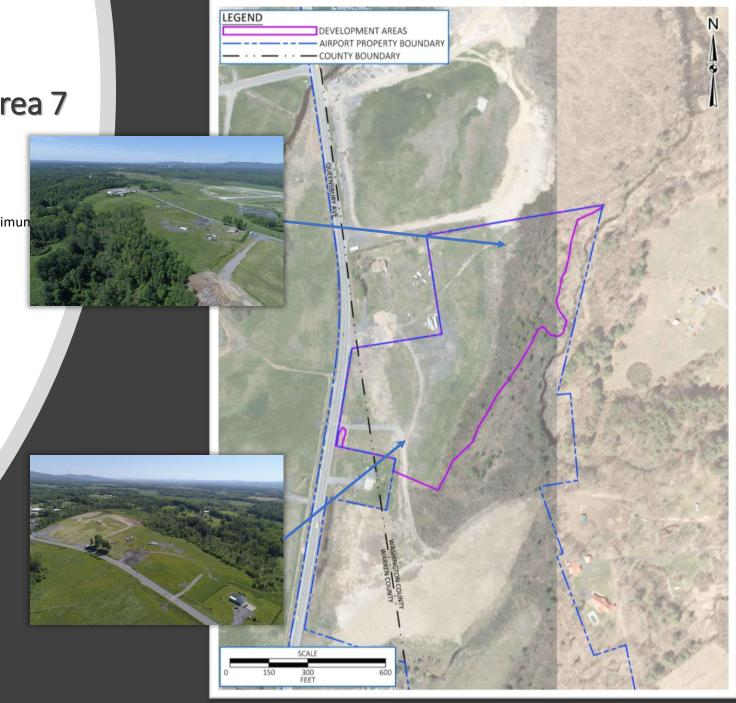
- Current Zoning:
 - Warren County: Industrial District, 1 acre minimum
 - Washington County: Park Industrial Commercial, 75,000 square foot minimun
- Size: 12 acres
- Preferred Development Scenario: Non-Aeronautical Use
- Maximum Building Height: 15' (CFR Part 77)

Utilities:

- Public Water: Available on Queensbury Ave
- Water Extension: 460'
- Public Sewer: Available on Queensbury Ave
- Sewer Extension: 500'
- Nearest Substation: 6,019' (Straight Line)
- Electric: Three-phase electric available on Queensbury Ave
- Telcom: Broadband Available on Queensbury Ave

Description and Requirements

- Site is Suited for Non-aeronautical Development and could be Connected via Access road to Development Area 8
- FAA Approval Requirements:
 - · Change of Use Approval
 - Airspace Review
 - Glare Analysis for Solar Development
 - · Pen and Ink Change to ALP
 - NEPA Requirements Dependent upon Proposed Development





General:

 Location: East side of Queensbury Ave, West of Runway 30, site is partially in Washington County

- Current Zoning:
 - Warren County: Industrial District, 1 acre minimum
 - Washington County: Park Industrial Commercial, 75,000 square foot minimum
- Size: 26 acres
- Preferred Development Scenario: Non-Aeronautical Use
- Maximum Building Height: 40' (CFR Part 77)

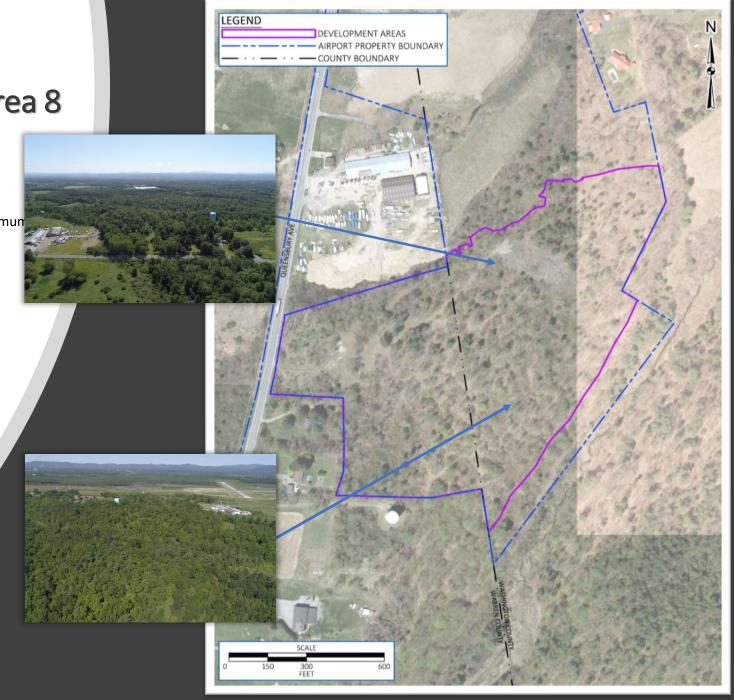
Utilities:

- Public Water: Available on Queensbury Ave
- Water Extension: 500'
- Public Sewer: Available on Queensbury Ave
- Sewer Extension: 770'
- Nearest Substation: 3,723' (Straight Line)
- Electric: Three-phase Electric Available on Queensbury Ave
- Telcom: Broadband Available on Queensbury Ave

Description and Requirements

- Site is Suited for Son-aeronautical Development and could be Connected via Access road to Development Area 7
- FAA Approval Requirements:
 - · Change of Use Approval
 - Airspace Review
 - Glare Analysis for Solar Development
 - · Pen and Ink Change to ALP
 - NEPA Requirements Dependent upon

Proposed Development McFarland Johnson





General:

• Location: West of Queensbury Ave, East of Runway 1

• Current Zoning: Industrial District, 1 Acre Minimum

Size: 31 Acres

• Preferred Development Scenario: Non-Aeronautical/Solar

Maximum Building Height: Varies Up to 60' (Part 77 Transitional)

Utilities:

• Public Water: Available on Queensbury Ave

Water Extension: 370'

• Public Sewer: Available on Queensbury Ave

Sewer Extension: 320'

• Nearest Substation: 4,173' (Straight Line)

• Electric: Three-phase Electric Available on Queensbury Ave

• Telcom: Broadband Available on Queensbury Ave

Description & Requirements:

• Suitable for Non-aeronautical or Solar Development

• Site is Readily Visible from Queensbury Ave and is Unlikely to Conflict with Airport Operations

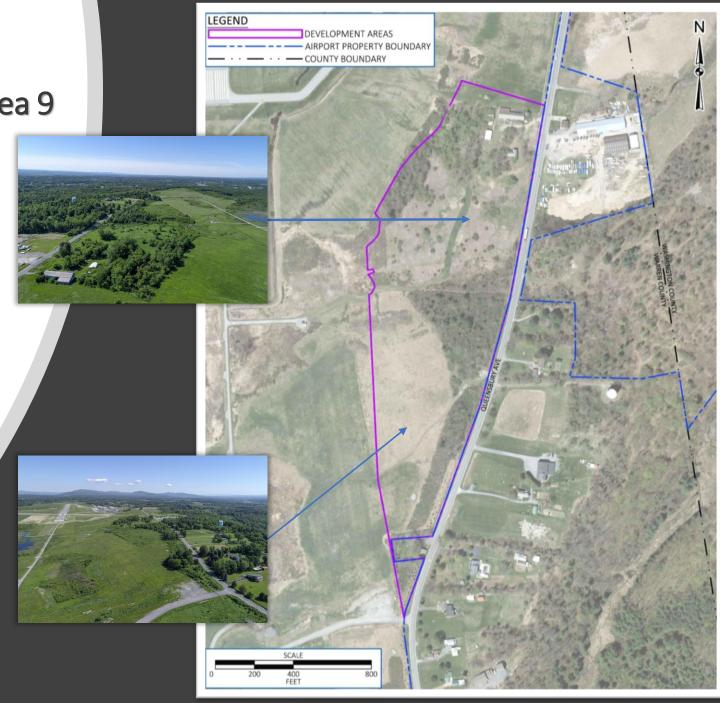
• FAA Approval Requirements:

· Change of Use Approval

Airspace Review

• Glare Analysis for Solar Development

Pen and Ink Change to ALP





General:

• Location: South of Runway 1

• Current Zoning: Industrial District, 1 Acre Minimum

• Size: 56 Acres

• Preferred Development Scenario: Non-Aeronautical/Solar

• Maximum Building Height: Varies Up to 60' (Part 77 Approach Surface)

Utilities:

• Public Water: Available on Queensbury Ave

• Water Extension: 800'

• Public Sewer: Available on Queensbury Ave

• Sewer Extension: 760'

Nearest Substation: 1,723' (Straight Line)

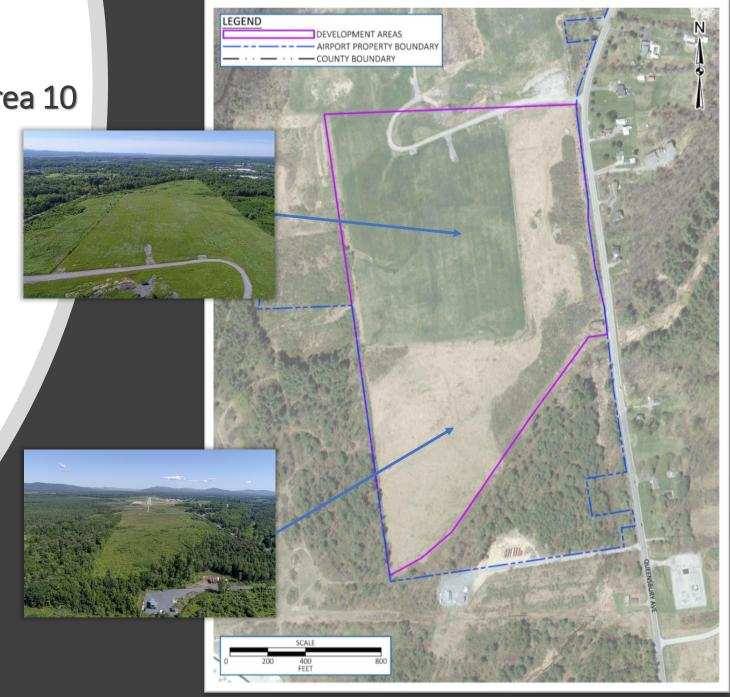
• Electric: Three-phase Electric Available on Queensbury Ave

• Telcom: Broadband Available on Queensbury Ave

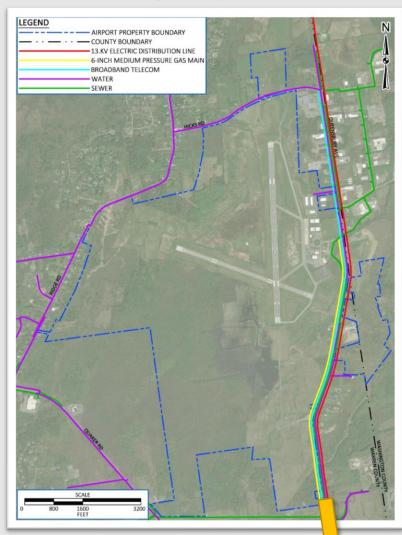
Description & Requirements:

• Site is Well Suited for Non-aeronautical Development with Appropriate Height Restrictions to Assure Compatibility with Runway 1-19

- FAA Approval Requirements:
 - Change of Use Approval
 - Airspace Review
 - Glare Analysis for Solar Development
 - · Pen and Ink Change to ALP
 - NEPA Requirements Dependent upon Proposed Development



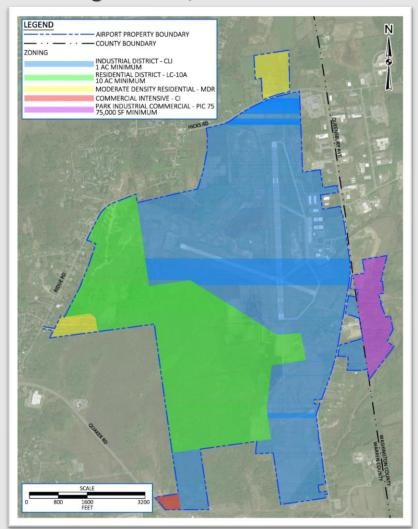
Existing Utility Locations



Environmental & Aeronautical Constraints



Zoning Districts / Minimum Lot Sizes



Large Multi-Phase Aeronautical Concept

LEGEND PHASE II

Large Single Aeronautical Concept



Solar Energy Facility Conceptual Locations

